Public Document Pack Winchester City Council

Meeting Health and Environment Policy Committee

Date and Time Tuesday, 5th December, 2023 at 6.30 pm.

Venue Walton Suite, Guildhall Winchester and streamed live on

YouTube at www.youtube.com/winchestercc

SUPPLEMENTARY AGENDA

The attached document, relating to the agenda item below was not available at the time the agenda was published.

Agenda Item.

7. Ecological Sites (HEP036) (Pages 3 - 14)

(HEP036 – Presentation Slides)

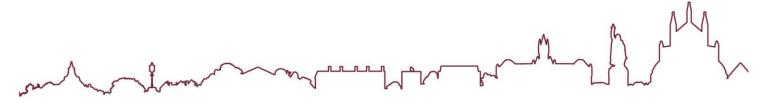
City Offices Colebrook Street Winchester SO23 9LJ Laura Taylor Chief Executive

All of the Council's publicly available agendas, reports and minutes are available to view and download from the Council's Website and are also open to inspection at the offices of the council. As part of our drive to minimise our use of paper we do not provide paper copies of the full agenda pack at meetings. We do however, provide a number of copies of the agenda front sheet at the meeting which contains the QR Code opposite. Scanning this code enables members of the public to easily access all of the meeting papers on their own electronic device. Please hold your device's camera or QR code App over the QR Code so that it's clearly visible within your screen and you will be redirected to the agenda pack.



05 December 2023

Agenda Contact: Claire Buchanan, Senior Democratic Services Officer Tel: 01962 848 438 Email:cbuchanan@winchester.gov.uk





Rick Smith Winchester City Council

Service Lead – Sustainability & Natural Environment



OUTLINE

- Types of "ecological site"
 - SAC/SPA
 - SSSI
 - SINC

 - Road verge
- Management & Maintenance
- Environment Act (BNG & LNRS)





TYPES OF SITE

Site name	Designation /classification	Statutory / Non-statutory	Site classification	Classification Level
River Itchen	SAC	Statutory	Chalk River	International
Hamble Estuary	SPA	Statutory	Estuary	International
Abbots Barton	None	None	Species-rich grassland	N/A
Bar End roundabout	None	None	Species-rich grassland	N/A
Chilcomb Rec	None	None	Species-rich grassland	N/A
Garrison Ground	None	None	Species-rich grassland	N/A
Gordon Avenue	None	None	Species-rich grassland	N/A
Greenacres	None	None	Pond / scrub	N/A
Hilliers Haven	None	None	Woodland	N/A
Ivy Close	None	None	Species-rich grassland	N/A
Joyce Gardens	None	None	Species-rich grassland	N/A
Land opposite Stanmore Rec	None	None	Species-rich grassland	N/A
Magdalen Hill Cemetery	None	None	Chalk grassland	N/A
Otterbourne Common	None	None	Species-rich grassland	N/A
Pitt roundabout	None	None	Species-rich grassland	N/A
Sainsbury roundabout	None	None	Species-rich grassland	N/A
St Cross roundabout	None	None	Species-rich grassland	N/A
St Faith's Meadow	SSSI	Statutory	Lowland meadow	National
St Giles Hill	None	None	Grassland / woodland	N/A
St Matthews Field	None	None	Species-rich grassland	N/A
Thurmond Crescent	None	None	Species-rich grassland	N/A
Topfield	FIT (tbc)	None	Grassland / woodland	National
Water Lane	None	None	Species-rich grassland	N/A
West Hill Cemetery	SINC	Non-statutory	Chalk grassland	County
Whiteshute Ridge	SINC	Non-statutory	Chalk grassland	County
Winnall Moors	SSSI	Statutory	Wetland	National
Winton close	None	None	Species-rich grassland	N/A




SPECIAL AREAS OF CONSERVATION (SAC)



E.g. River Itchen




SITES OF SPECIAL SCIENTIFIC INTEREST (SSSI)



E.g. Winnall Moors



SITES OF IMPORTANCE FOR NATURE CONSERVATION (SINC)



E.g. Whiteshute Ridge, Badger farm



FIELDS IN TRUST DEDICATION (FIT)



E.g. Topfield, Kingsworthy



ROAD VERGE

E.g. Winton Close







MANAGEMENT & MAINTENANCE







ENVIRONMENT ACT 2021

- **§** 1. Biodiversity Net Gain
- § 2. Local Nature Recovery Strategies
- 3. Enhanced Biodiversity Duty





NATURE IMPROVEMENT PLAN (NIP)

- Update / renewal of WCC BAP
- Inclusion of elements coming out of Environment Act 2021
 - BNG
 - **LNRS**
- Set measurable targets
- Utilise nature-based solutions Page 13
 - Combine with health & wellbeing
 - Combine with carbon neutrality
 - Combine with flood alleviation





Any Questions?



Westhill Cemetery SINC

